# CASHIERS GREENWAY RABBLE MASTER IMPLEMENTATION PLAN



PLAN DEVELOPED BY:





CASHIERS, NORTH CAROLINA



THIS PLAN WAS DEVELOPED FOR VISION CASHIERS TO ENVISION THE FUTURE OF THE RAMBLE, A GREENWAY IN THE MOUNTAIN TOWN OF CASHIERS, NORTH CAROLINA. THIS PLAN IS INTENDED AS A COMPREHENSIVE IMPLEMENTATION PLAN FOR THE NEXT 15-20 YEARS OF THE LIFE OF THE RAMBLE.





| GUIDING PRINCIPLES OF THIS PLAN1 |
|----------------------------------|
| CHAPTER 1   INTRODUCTION 2       |
| VISION & GOALS                   |
| BACKGROUND                       |

CHAPTER 2 | WAYFINDING GUIDE ...... 5

| THE WAYFINDING & BRANDING FAMILY 6  |
|-------------------------------------|
| THE KIOSK                           |
| WAYFINDING BOLLARDS & PLACEMAKING 8 |
| BOLLARD RETROFIT & BLAZES           |
| SURFACE TREATMENTS9-11              |

### CHAPTER 3 | IMPLEMENTATION PLAN. 12

| TYPOLOGIES OF THE RAMBLE13                       |
|--|
| REGIONAL CASHIERS IMPLEMENTATION PLAN16          |
| DETAIL VILLAGE IMPLEMENTATION PLAN17             |
| TRAIL PHASING PLAN 19-21                         |
| WAYFINDING LOOPS & ADA ROUTE22                   |
| PROJECTS THAT IMPACT STATE<br>MAINTAINED ROADS23 |
| RECOMMENDATIONS                                  |

| CHAPTER 4   STAKEHOLDER & PUBLIC                         |
|--|
| PROCESS SUMMARY27  |
| FEEDBACK ON THE WAYFINDING GUIDE28                       |
| STAKEHOLDER COMMENTS ON OVERALL<br>IMPLEMENTATION PLAN29 |

# GUIDING PRINCIPLES OF THIS PLAN

RECOMMENDATIONS IN THIS PLAN ARE GUIDED BY THREE PRINCIPLES:

# **1. ENHANCE WAYFINDING**

AN IMPROVED WAYFINDING SYSTEM IS THE #1 IMMEDIATE NEED TO INCREASE USE AND THE QUALITY OF EXPERIENCE.

The Stand of the State of the

# 2. USE THE IMPLEMENTATION PLAN AS A ROAD MAP


NN.I BARRES

THERE ARE MANY STOPS ALONG THE WAY TO GET TO A SYSTEM THAT IS WIDELY USED AND SEEN AS THE CORE TO CASHIER'S TRANSPORTATION & RECREATION NETWORK.

# 3. PARTNERS & STAKEHOLDERS ARE CRITICAL IN THIS PROCESS

AS AN UNINCORPORATED COMMUNITY, CASHIERS RELIES ON A CADRE OF PARTNERS AND VOLUNTEERS. A NETWORK OF PRIVATE-PUBLIC PARTNERSHIPS WILL BE NEEDED TO ACCOMPLISH THIS PLAN.

1



# VISION

THE CASHIERS GREENWAY RAMBLE REVITALIZATION WILL IMPROVE COMMUNITY VITALITY AND WELLBEING BY ENCOURAGING EXERCISE AND IMPROVING HEALTH, AS WELL AS CONTRIBUTE TO ECONOMIC STABILITY BY ROUTING USERS THROUGH THE COMMERCIAL DISTRICT ALONG A VISUALLY CLEAR AND COHESIVE IN-TOWN PATHWAY.

# GOALS

The long-term goal of this project is to establish a sustainable greenway that can be included in the Jackson County greenway complex. The primary objectives of this project are as follows:

- Document current usage and user satisfaction with The Ramble trail condition, location, and accessibility.
- Obtain a perpetual easement from existing property owners in The Ramble footprint.
- Using expert assessment, develop a Ramble Master Implementation Plan that improves the condition of the existing trail, incorporates other existing trails into the Ramble, identifies potential new pathway expansion.
- Upgrade the existing Ramble conditions and incorporate existing trails.
- Establish a sustainable on-going Ramble maintenance program.
- Evaluate the pathway expansion to improve Ramble connectivity to key Cashiers locations.
- Extend the Ramble, if deemed feasible and sustainable.
- Market the revitalized Ramble to increase usage.
- Evaluate The Ramble usage change and user satisfaction at the project end to determine the impact of this project and grant.



# BACKGROUND

# **PRESERVING THE CASHIERS CORRIDOR (2014)**

### A GREENSPACE & GREENWAY ASSESSMENT OF IMPORTANT GREENSPACE, PUBLIC PATHWAYS, & TRAIL CORRIDORS IN THE CASHIERS, NORTH CAROLINA COMMUNITY

This project was specifically aimed to map existing public trails, identify gaps within the current trail system, and identify key greenspace properties that would protect parts of the existing or future trail sites and/or important natural or cultural sites for the Cashiers Community. Several maps were provided showing the locations of all pedestrian corridors within the Village of Cashiers, and provides an excellent basis for understanding the pedestrian connectivity of the area. Overall, the document shows that Cashiers has approximately 3.7 miles of publicly-accessible and marked trails as well as an additional 2.7 miles of unmarked trails that are commonly used by the public.

# **CASHIERS SMALL AREA PLAN (2018)**


The Cashiers Small Area Plan was produced to provide a direction for growth and development in Cashiers. With regards to The Ramble, this plan specifically looked at the existing transportation corridors in and around the Village of Cashiers. The plan identified ways to improve physical and social connectivity throughout the village as well as identifying outdoor recreation as having an important economic impact within the community.


Within the plan a land-use framework was developed, dividing the greater Cashiers region into seven districts as a guide for growth. This framework identified a unique character for each district. It presented the connectivity between these districts as being of great importance.

Overall, the plan recommends encouraging pedestrian oriented design. Within the document, a map of existing pedestrian corridors including sidewalks and trails was included. This map also showed recommended locations for new sidewalks, trails and locations for improving the safety of intersections.

The plan specifically recommends the following for The Ramble trail system:

- Improve signage and wayfinding.
- Develop and install map kiosk.
- Develop and implement maintenance program, improve drainage.
- Explore formal easements to secure the future of The Ramble.
- Improve ADA accessibility, aesthetics, and lighting.





## INTRODUCTION

Wayfinding improvements are needed to create a cohesive and easy experience for users as they navigate for transportation or exercise. Wayfinding signs can inform a user on directions, destinations, and difficulty, can serve as placemaking, and can even aid in identifying one's location in case of emergencies. The following wayfinding "family" is a combination of existing retrofits and new features for The Ramble Trail.

#### MATERIAL PALETTE FOR WAYFINDING



## **PHASING & IMPLEMENTATION**

**Early Phasing:** Easy first steps to implement wayfinding include:

- Retrofitting existing bollards with upgrades as the least expensive option
- Installing surface treatments in priority areas where signage is lacking or safety is a concern
- Installing 1-2 signs attached to existing lighting at brewery
- Upgrade existing kiosk with new map and logo

#### Future Phasing: Next steps may include:

- Installing 1-2 kiosks at key locations
- Work with landowners to install benches and lighting
- Install the wayfinding bollard where wayfinding maps may be needed or where new pathways are created
- Continue to install surface treatments

#### **Ongoing Maintenance Needs:**

- Repaint surface treatments every 3-5 years
- Re-stain sign posts every 5 years
- Inventory maintenance needs every year

#### THE RAMBLE WAYFINDING FAMILY & BRANDING



**Utilizing The Ramble Branding in Wayfinding.** A new logo has been developed in conjunction with this guide. All wayfinding should follow the brand guidelines related to color and logos.

**Utilizing Sub-branding/Trail Loops Markers.** The Ramble is proposed to have different loops that are given unique markers or a sub-brand to allow users to more easily locate where they are in The Ramble Trail system.

# SCALE

# SYSTEM-WIDE

System-wide wayfinding should be located at major gateways/trailheads and will allow users to orientate themselves to the entire system.

## JUNCTIONS & PLACEMAKING

Junction or placemaking wayfinding can be integrated into a part of a site where there is a congregation of heavy traffic and need for orientation to the larger system.

# SITE MARKERS

Site markers give assurance that users are still on The Ramble Greenway and can give direction if the path meanders. This includes surface treatments.


CHAPTER 2 | WAYFINDING GUIDE RAMBLE TRAIL MASTER IMPLEMENTATION PLAN

6

## **KIOSK (PROPOSED AND RETROFIT)**

ш

SCALE



### **NEW KIOSKS**

A new kiosk in a few key locations would help elevate the visibility of The Ramble. This kiosk would be branded and can include the following system-wide information:

- User designation (ease and ability of use), noting what is ADA accessible
- Mileage or walking time to destinations
- Loops and their color/ symbol designations
- Emergency contact info
- Sponsorship info
- Leave No Trace principles
- Day hiking essential principles

#### **POTENTIAL LOCATIONS**

The Cashiers Visitor Center & Chamber of Commerce, Glenville-Cashiers Recreation Park, McKinney Meadow, the Southernmost trailhead, and The Village Green



# THE RETROFITTED KIOSKS

Existing signs along The Ramble can be retrofitted at a minimum by incorporating the logo and a wayfinding map and/or by integrating laser cut steel elements into the existing kiosk structures.

#### MATERIAL PALETTE



#### **PLACEMAKING & JUNCTIONS**

Ð Þ 0 ш  $\leq$ Þ ト Ζ ດ

SCALE

**Ramble logo and** wayfinding map countersunk on fiberglass panel that is epoxied to bench



#### PLACEMAKING SIGNS

Two reoccurring elements can be placed throughout the greenway to enhance sense of place and provide wayfinding.

The Light: Taken from Whiteside Brewery's lighting style, this light can be upgraded (at the brewery) or installed in new key locations. Lighting also will encourage users to use The Ramble at night after dining or a visit at the brewery. Lighting typically increases trail use due to a higher perception of safety.

The Bench: Benches can be located along The Ramble and can be sponsored by different organizations.

#### **POTENTIAL LOCATIONS**

Core Cashier Village areas, Whiteside Brewery, and public park space (placed at path junctions). Work with willing commercial landowners who are installing new lighting.

9









RAMBLE

8

## THE WAYFINDING **BOLLARD**

Wayfinding bollards should be used at junctions of major pathways or where loops converge.

#### **POTENTIAL LOCATIONS**

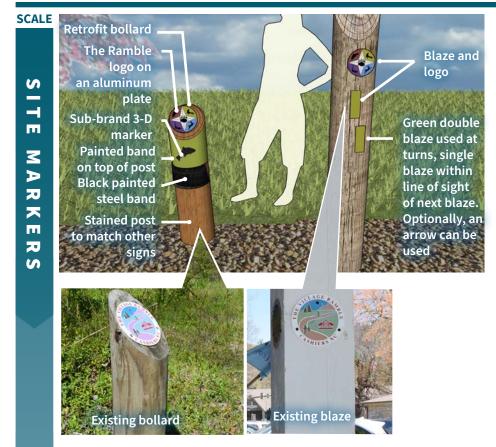
All major junctions of loops or where the Basic Bollard (following page) does not provide enough information.

Post wrapped with fiberglass panel with wayfinding map and logo Sub-brand marker identifies what loop you are on, can be 3-D printed plastic or laser cut metal

> 6x6" stained wood post

Galvanized/ painted steel base bracket

#### **BOLLARDS, BLAZES, & SURFACE TREATMENTS**



## SURFACE TREATMENTS

Surface treatments can be used on-road, in parking lots, and on street crossings. Painting of the surface can aid in wayfinding but also elevate the visibility and safety of users. Painting the surface is part of a movementknownas "tactical urbanism", that allows citizens to participate in improving public spaces. A guide to implementation and specifications can be found at *www.tacticalurbanismguide.com*. Some of the key guidance for implementing are:

**Use stencils.** Sign companies can cut balsa wood stencils that can be used by volunteers who spray paint the stencils.

**Select paint for longevity.** Basic tempera or traffic paint can be used in the short-term, but long term recommendations include acrylic asphalt paint, or professionally applied pigment polymer cement, street bond pavement coating, or thermoplastics. Paint may need to be reapplied every 5+ years. See the case study of the Coxe Street Tactical Urbanism project for materials used. Easily found traffic spray paint was successfully used for surface treatments. This study can be found on page 11.

## **BOLLARD (RETROFIT)**

The existing bollards can be upgraded to fit into the wayfinding family by utilizing some minor and inexpensive upgrades proposed on the left. This bollard can be used as a path marker on new trail segments where minor junctions occur or to mark mileage segments (for longer proposed paths).

## BLAZES

Blazes are rectangular swaths of color that indicates you are on a trail. Blazes should be used for two occasions:

**Natural surface trails:** Trails in woods can use existing trees for blazing.

**Commercial areas:** Where the trail passes through commercial store fronts, columns surrounding the path can incorporate the logo and arrows.


#### **POTENTIAL LOCATIONS**

Retrofit all existing bollards and install blazes in appropriate locations.

#### MATERIAL PALETTE



### **BOLLARDS, BLAZES, & SURFACE TREATMENTS (CONTINUED)**



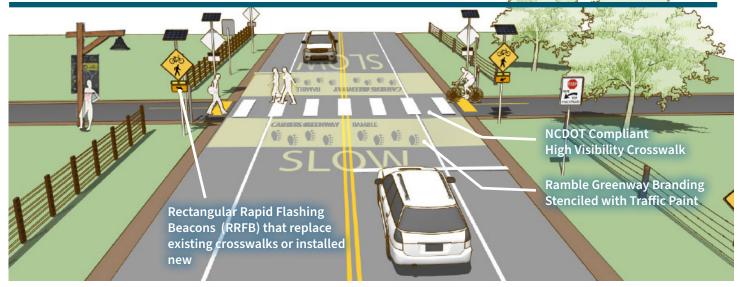


#### **POTENTIAL LOCATIONS**

Road crossings, crossing of parking lots, where the path is the street for short stretches. Coordinate with landowners, NCDOT, and Jackson County to develop a cohesive plan for implementation and maintenance. Sidewalks that are part of the system can also be stenciled with surface treatments.



## SURFACE TREATMENTS AT ALL STATE-MANAGED ROAD CROSSINGS



#### WAYFINDING ON STATE ROAD CROSSINGS

Anything within NCDOT right-of-way will need to be cleared and in compliance with NCDOT standards. This includes all wayfinding. NCDOT follows strict federal standards and a standards high visibility crosswalk will be needed.



#### COXE STREET, ASHEVILLE TACTICAL URBANISM CASE STUDY

Asheville on Bikes led the efforts in installing short-term measures to slow traffic and enhance safety for pedestrian and bicyclists on Coxe Street in Asheville, North Carolina. Some of the tactics used can be replicated for The Ramble. Some lessons shared by their executive director include:

- **Stencils:** Balsawood stencils were cut out at a sign shop. The wood stencils will last many years, and will be durable with repeat volunteer use.
- Paint use for high traffic areas: Rustolium traffic paint (found in a spray can at many hardware stores) was used where heavy foot and car traffic occurs. This is anticipated to need retouching every 2 years.
- **Paint use for lower traffic areas:** a latex with grit (for non-slip surface) mix is painted with a brush. This should be used for lower vehicle traffic areas and lasts 2-3 years.

Both applications should be done on a week of dry weather so it has time to cure.

**Rectangular Rapid Flashing Beacons, or RRFBs, can help improve safety and visibility of greenway users**. Currently it is reported that many cars ignore the exiting crosswalks. It is recommend these RRFBs run on solar panels. Cost can be prohibitive, ranging from \$15,000-40,000. Any other signs or wayfinding elements are recommended to be set out of the right-of-way or an encroachment agreement would be needed.

### **OTHER PLACEMAKING FEATURES**


Other amenities along The Ramble that can incorporate brand and enhance the experience and comfort should be considered. Since much of The Ramble travels through private property, the suggested amenities would be at the discretion of the property owner and in some cases would require financial obligation (use of utilities, etc), which may become impracticable. Some of the following amenities might include:

**Hydration stations:** Since there is no public water system, these stations would have to connect into private wells. These may only make sense to be located where there is public recreation use currently.

**Trash receptacles:** Branded trash receptacles could be branded with The Ramble logo.

**A note on outdoor light fixtures:** The outdoor light fixtures would be most recommended on public recreation lands. Whiteside Brewery set a precedent of this lighting type. Future commercial owners should consider incorporating, but would be responsible for the utility cost.

**Storybook trails:** This is a series of signs along a trail that are individual pages from a storybook intended for children to combine exercise, reading, and nature. One of these is proposed at the Village Green. The Ramble has the opportunity to incorporate others, like at the County park.



## **TYPOLOGIES OF THE RAMBLE**

Different trail types are specified for The Ramble, to create a total connected system. These typologies include:

**GREENWAY 8-FOOT PATH:** Two typologies may be considered here:

Crushed Stone: The path is made of decomposed granite with a sub-base. This surface can be ADA accessible if maintained. Ideally less than 5% grade is maintained, and stabilizers can be used to keep stone in place.

Pervious Pavement (Optional): Porous pavement can be used where steeper grades would cause erosion of the crushed stone. It can also be used to resurface existing portions of The Ramble (where chip seal is eroding). Porous pavement can be poured directly on top of the existing hard surface, or for new trail, it would need a sub-base. This can also be used where grades steeper than 10% occur, but ideally less than 5% for ADA accessibility.

**ON-ROAD GREENWAY:** While no new trail will be built, upgrades via wayfinding will help create a cohesive system. See Surface Treatments in the Wayfinding Guide chapter. A yield roadway, an experimental AASHTO recommendations, may also be a good option for certain places like Cashiers Lake Road.

**GREENWAY 10-FOOT PATH:** This typology is required for state and federally funded projects and the county's standard specification for a greenway. It is most often used when ADA access is needed. No section is currently specified for this but if NCDOT or County partnership is pursued, this typology may be needed.

**NATURAL SURFACE TRAIL:** This is recommended for areas where there are topographical constraints. There is only one existing trail that follows this typology. Future extensions to the Blue Ridge and Summit Charter Schools could utilize this typology.

**SIDEWALKS (5-6 FOOT):** New sidewalks will complete sections where a full greenway can not be completed. The North Carolina Department of Transportation (NCDOT)-Division 14 has worked with Vision Cashiers and has a typical of 5 feet for a sidewalk. Greenways typically have more use and need a greater width. This plan recommend a minimum of 6 feet (to allow two passing users comfortably pass). DOT will likely only pay for what their standards is and beyond that a local match would be required.

**BOARDWALK:** The boardwalk at the Village Green could increase accessibility of the system if it is officially considered part of The Ramble. However, it is currently in disrepair and would need improvements to make it safe and accessible.

ADA ACCESSIBILITY: Several trail typologies allow for ADA

# accessibility. See page 22 for recommended ADA paths.

|                 |  | ,,,,,,,,,,,,,,,,,,,,,,,,,,,,,,,,,,,,,,,   |  |  |  |   |
|-----------------|--|---|--|--|--|---|
|                 | Greenway   | Greenway  | On-road Greenway   |  |  |   |
| TYPE            | Crushed Stone<br>8-Foot Path   | 8-Foot Pervious<br>Pavement   | (Surface<br>Treatments)  | Natural Surface<br>Trails  | Concrete Sidewalk  | Boardwalk/Bridge<br>& Retrofit  |
| SURFACE         | 8-foot wide<br>crushed stone surface   | 8 -foot wide path   | On street paint/<br>stenciling   | 3-5 foot wide natural surface  | 5-6 foot wide concrete path  | Wood or Concrete<br>Boards  |
| AVERAGE<br>COST | \$30 / linear foot   | \$90 / linear foot  | \$3 / square foot  | \$10 / linear foot   | \$35 / square foot   | \$200 / linear foot<br>(new)  |
| NOTES           | Crushed stone paths<br>can be built to meet<br>ADA guidelines.   | Quick, low impact<br>installation by<br>certified installers.<br>Heavy duty, flexible,<br>and highly porous.<br>Can meet ADA<br>guidelines. | Markings can also<br>function as a traffic<br>calming measure.                                 | Refer to sustainable<br>trail guidelines or<br>use a professional<br>trail builder that is<br>familiar with these<br>guidelines. | Sidewalk<br>recommendations<br>based on priorities<br>given by Vision<br>Cashiers who has<br>been working with<br>NCDOT. | A repair for the<br>existing Village Green<br>is recommended.<br>Small sections of<br>boardwalk may<br>potentially be needed<br>near Lake Cashiers. |
| WHEN TO<br>USE  | Recommended as<br>the main typology of<br>the greenway system,<br>to be used on routes<br>with flatter grades. | Glenville-Cashiers<br>Recreation Park,<br>where steeper slopes<br>would require a paved<br>surface.   | Area where space for<br>a trail or sidewalk is<br>unavailable, but a<br>connection is desired. | Longer distances<br>connectors, like to<br>Summit Charter<br>and Blue Ridge<br>Community School<br>or other wooded<br>sections.  | Along highways,<br>where more heavy<br>flooding occurs, in<br>front of businesses.                                       | Environmentally or otherwise sensitive areas.   |

12 CHAPTER 3 | IMPLEMENTATION PLAN

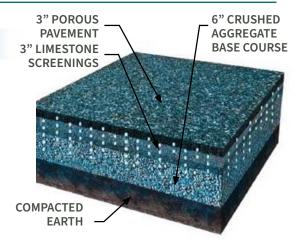
RAMBLE TRAIL MASTER IMPLEMENTATION PLAN

#### **TYPOLOGY SPECIFICATIONS**



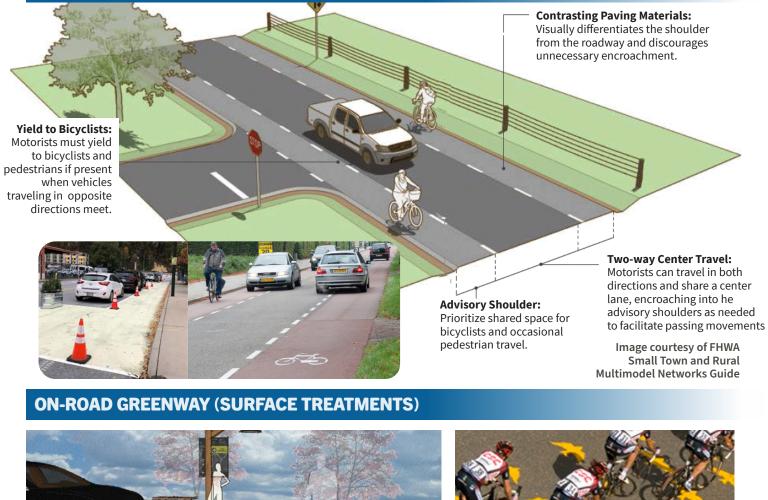
### **PERVIOUS PAVEMENT (OPTIONAL)**

Pervious paving is typically made of a recycled rubber, mixed with epoxy and stone. It is porous, sustainable, and not as susceptible to freeze-thaw as other harder surfaces.




### **TYPOLOGY SPECIFICATIONS (CONTINUED)**

## **ON-ROAD GREENWAY (YIELD ROADWAY)**

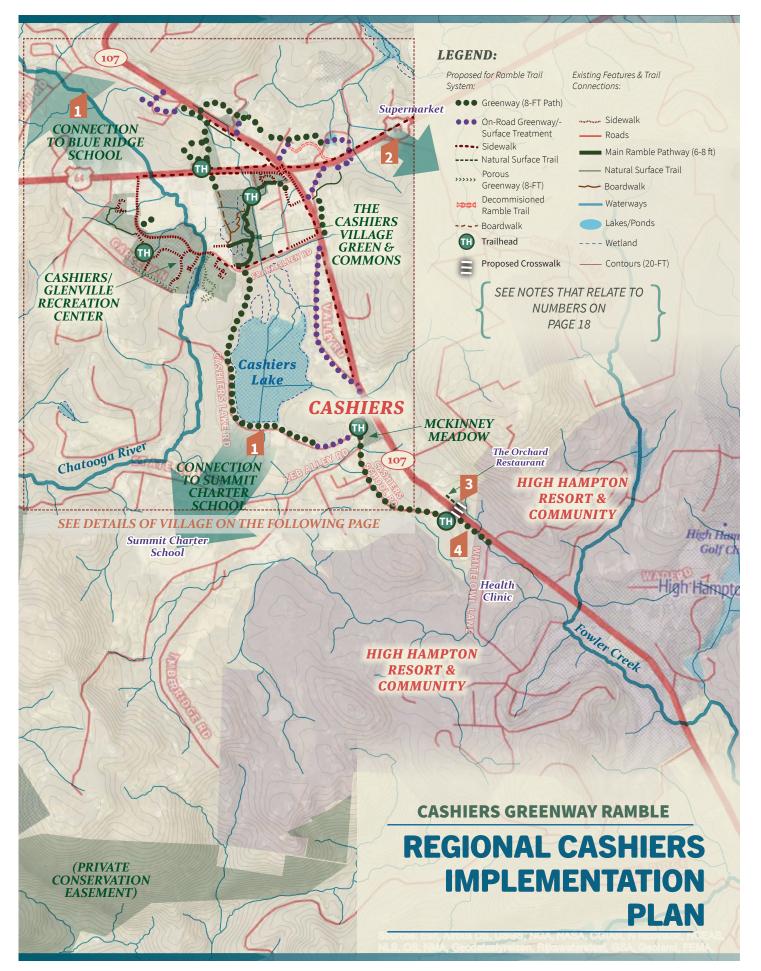


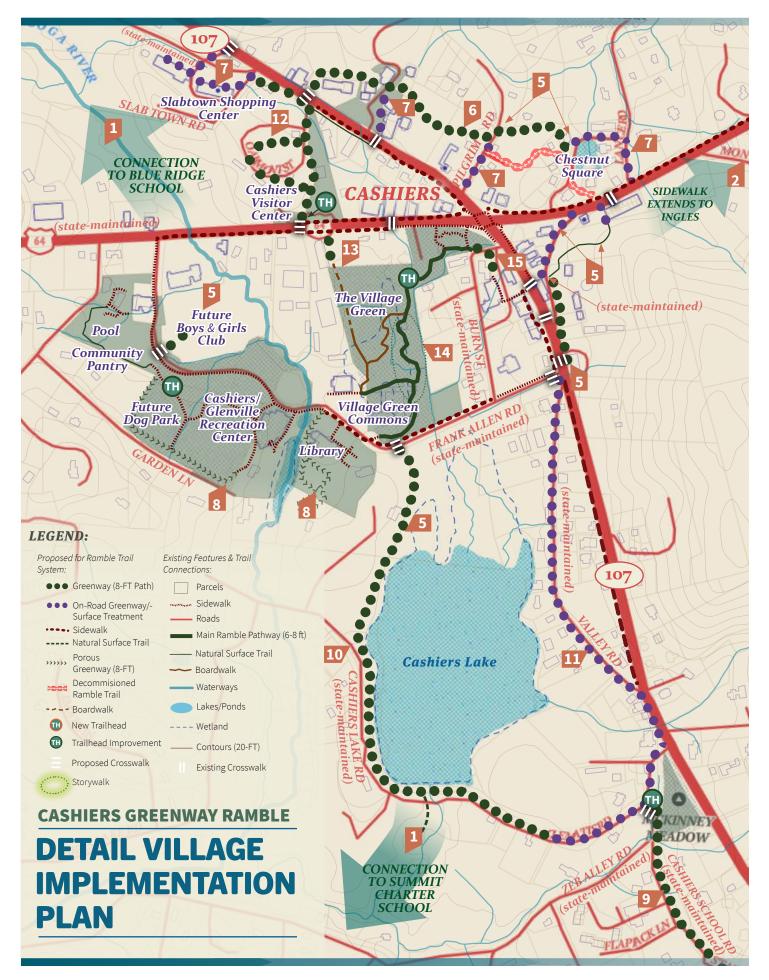


#### **NATURAL SURFACE TRAIL**









## NOTES ON THE PROPOSED SYSTEM

**CONNECTIONS TO THE SCHOOLS.** Natural surface trail connections are recommended for all school connections. A trail that is 3-5 feet wide, compacted, relatively flat, and follows sustainable trail guidelines is recommended.

2 MONTE VISTA ROAD CONNECTION. This road connects to the northern residential development of the High Hampton Communities. The beginning section of the road is managed by the state. Connectivity to residences and a connection along Monte Vista Road should be considered in the long-term.

**TRAILHEAD AND HIGHWAY 107 CROSSING.** A trailhead is proposed at or near the Cashiers United Methodist Church larger parking lot. A crossing of Highway 107 is proposed to connect to the Orchard Restaurant across the street. A short natural surface trail can connect the crossing to the restaurant.

**CONNECTIONS TO THE HEALTH CLINIC.** Connection to the clinic would require working with Blackberry Farms/High Hampton for a short section. The pathway could travel within the powerline easement that parallels closely to the highway.

**5 PROPOSED REDEVELOPMENT TO AFFECT LOCATION OF RAMBLE.** Several areas have proposed new or redevelopments on the docket. Alignments in these areas are conceptual, but design should be coordinated with the developer early in planning.

**6 SECTION OF WHITESIDE BREWERY, JUST NORTH 6 OF LAURELWOOD INN, IS RECOMMENDED TO BE RESURFACED.** Consider resurfacing with the crushed stone or previous paving typology

**WORK WITH COMMERCIAL PROPERTY OWNERS TO GET BUY-IN ON PROPOSED SURFACE TREATMENTS.** Confirm with commercial businesses/property owners that all support and understand the goal of the surface treatment approach.

**PATHWAYS TO BE CONSIDERED IN FUTURE PARK MASTER PLANNING PROCESS.** If the county finalizes any future plans for the park, work with them to consider internal circulation that becomes part of the The Ramble, including a connection to the proposed dog park.

**CONSIDER A PHASED APPROACH FOR CASHIERS SCHOOL ROAD.** In the short term signage or on-street "sharrow" markers can be implemented so that the route can be on-road. In the meantime, coordinate with landowners and NCDOT to implement a greenway on the east side of the road. **YIELD ROADWAY RECOMMENDED FOR CASHIERS LAKE ROAD.** An on-road greenway (see typologies) may be the simplest solution. Street marking within the pedestrian lane of the yield roadway can also aid in user visibility.


**SIGN VALLEY ROAD.** As a low-speed and low-trafficked road, immediate signage of this road as a "share the road" scenario and can eventually create a loop around Cashiers Lake.

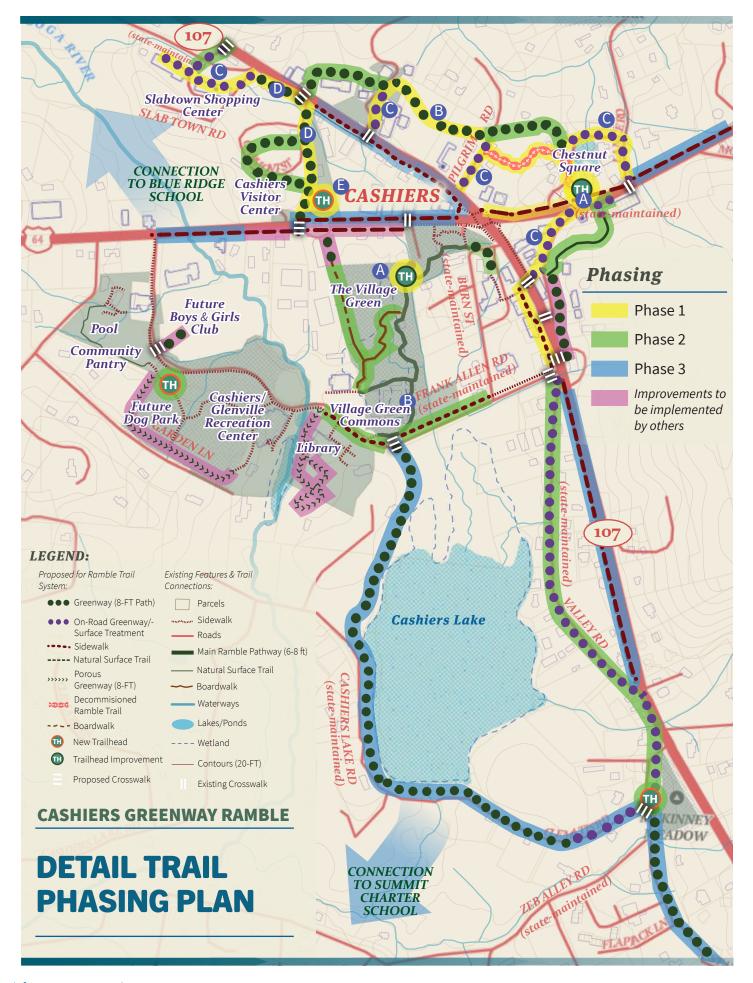
**OAKMONT STREET LOOP.** Oakmont Street does not currently exist. The proposed loop should be planned as part of any future development of the Highlands Cashiers Health Foundation property. The Foundation property could incorporate a fitness loop used for outdoor fitness stations. If paved, it could also cater to young users who use scooters, bikes, etc.

**WORMY CHESTNUT PROPERTY.** This property is under redevelopment and the owner is open to implementing the system on their property.

**POTENTIAL STORYWALK LOCATION.** A storywalk, or series of storytelling panels will be installed along The Ramble here. This will be geared towards children and possibly illustrated and written locally.

**RESURFACING OF TRAIL ON THE CORNER OF VILLAGE HOUND.** Trail is currently pea gravel. A resurfacing is needed. Pervious pavement or crushed stone is suggested.





# **COST ESTIMATE PHASE 1**

\*Unless otherwise noted, all costs are assumed to be installed by volunteer labor

Qty Cost

Total Notes\*

## phase 1

Phase

1

# PHASE 1 PROJECTS (BUDGETING FOR THE \$20,000 GRANT)

#### TOTAL MILEAGE: 0.40 MILES

#### Sidewalk On Highway 64 and 107 (being implemented 2020-2021, funding in hand)

| A | <b>Existing Trailhead Kiosk</b> (Banner Stand) <b>Map</b><br><b>Replacements</b> (upgrade with logo, map) | 3 LS  | \$2,500 | \$2,650 | \$2500 Estimate to include design and \$50<br>printing foamcore mat per kiosk, including<br>the Village Green, the community center<br>kiosk, and the Chestnut Square kiosk. |
|---|---|-------|---------|---------|--|
|   | <b>Wayfinding</b> (update existing bollards with stain, paint, custom aluminum logo, & steel band)        | 10 EA | \$125   | \$1,250 | If desired, just the updated logo can be installed first, for approximately \$60-80.   |

# B Whiteside Brewery Upgrades (placemaking sign on light post, pathway resurfacing and repair) (Note: if easement cannot be secured for this section, Project D should be pursued for funding and the \$11,000 reallocated to it.

| Wayfinding Sign On Light Post   | 1 EA   | \$2,000 | \$2,000 | Includes graphic design work /installation costs.        |
|---|--------|---------|---------|--|
| Path Repair Where Mulch Path And Erosion Is<br>Occurring (Use Rubberized Permeable Paving<br>Due To Steeper Slopes) | 100 LF | \$90    | \$9,000 | Includes installation costs (laid like typical asphalt). |

#### Surface Treatments On Pavement (cost for paint)

|   |        | TOTAL    | \$23,664 | with 15 % Contingency   |
|---|--------|----------|----------|---|
|   |        | Subtotal | \$20,578 |   |
| Connection To Slabtown Road                   | 476 LF | \$4      | \$1,547  |   |
| Connection On Chestnut Square                 | 576 LF | \$4      | \$1,872  | Includes approximate cost of \$500 for stencils   |
| Connection In Front Of Zollars Hardware Store | 308 LF | \$4      | \$1,001  | PPE cost is not included this amount.   |
| Connection To Bucks Coffee (Pilgrim Road)     | 387 LF | \$4      | \$1,258  | It is recommended that Vision Cashiers<br>purchase personal protection equipment<br>(PPE) like safety vests, gloves, etc. |

# PHASE 1 (IF ADDITIONAL FUNDING ACQUIRED)

#### TOTAL MILEAGE: 0.19 MILES

| D | HCA Property Trail Improvements                        |        |      |          |  |
|---|--|--------|------|----------|--|
|   | 8' Crushed Stone Trail                                 | 827 LF | \$30 | \$24,810 | Includes installation costs.                             |
|   | Rubberized Permeable Paving (Due To Steeper<br>Slopes) | 169 LF | \$90 | \$15,210 | Includes installation costs (laid like typical asphalt). |

#### Chamber Of Commerce Trailhead & Parking

| Trailhead Kiosk With Map With Post Base<br>(Including Structure, Logo, Map) | 1 EA | \$10,535 | \$10,535 | Stone base price not included, cost estimated for professional installation. |
|---|------|----------|----------|--|
|   |      | Subtotal | \$50,555 |  |
|   |      | TOTAL    | \$58,138 | with 15% contingency   |

Units: EA = Each, LF= Linear Feet, SF= Square Feet, LS = Lump Sum

NOTE: 1) Cost estimates are preliminary and subject to change. Inflation of 20-30% annual of cost should be considered when using for future planning and implementation.

# **PHASE 2 & 3 PROJECTS**



# PHASE 2 (NCDOT COORDINATION PROJECTS)

#### **New NCDOT Road Crossings**

- Schoolhouse Road NEW Crossing on Cashiers School Rd near McKinney Meadow
- NEW Crossing on 107 near Slabtown
- NEW Crossing from HCA property on 107
- NEW Crossing on Frank Allen Rd near Village Green
- NEW Crossing on Frank Allen Rd near intersection with 107

#### **Upgraded NCDOT Crossings**

- Upgrade Crossing on 107 near Zollars Hardware Store
- Upgrade Crossing on 64 near Village Green
- Upgrade Crossing on 107 near Village Walk shopping
- Upgrade Crossing on 64 at Chestnut Square

#### Frank Allen Road Sidewalks (0.31 mi)



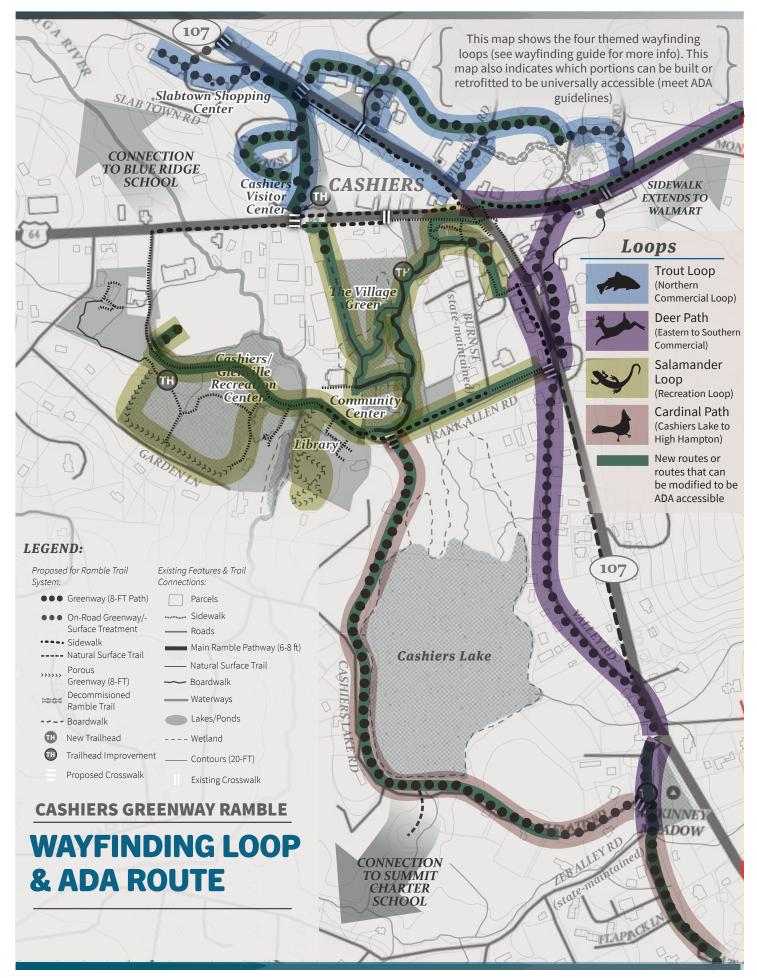
# PHASE 2 TOTAL LENGTH: 1.17 MILES

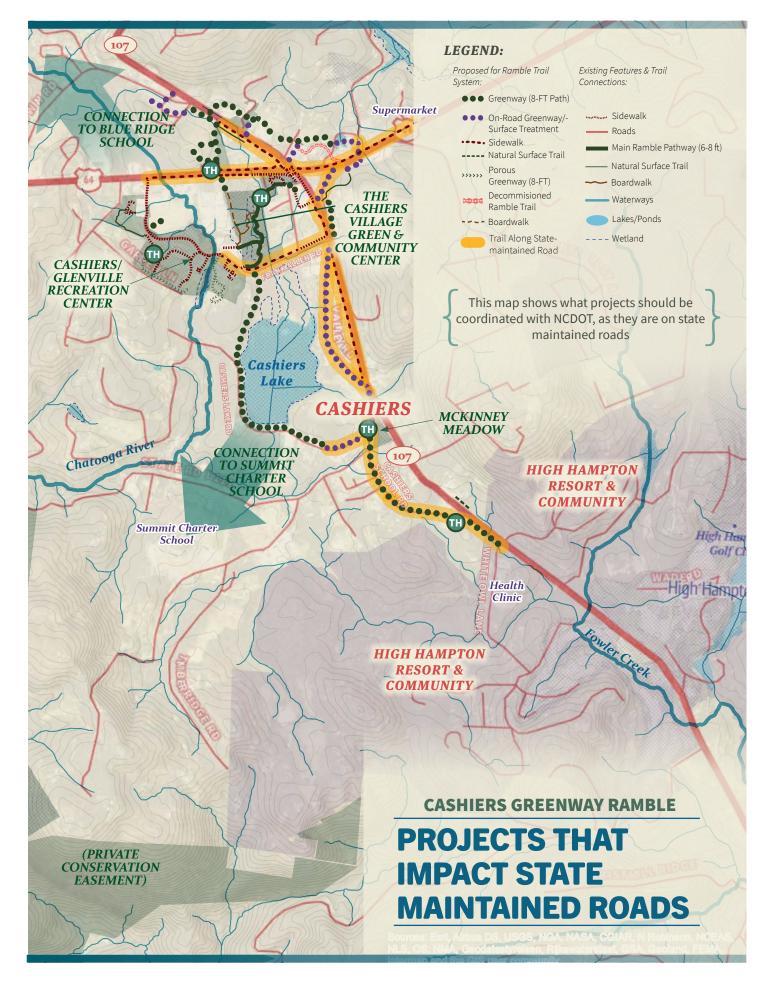
- Install new wayfinding bollards and upgrade existing bollards
- Repair Village Green Bog Walkway/Boardwalk and incorporate The Ramble's branding/wayfinding (0.12 mi)
- Work with property developers to implement Phase 2 trails that have proposed developments (see note 5 on page 21) (0.22-0.23 mi)
- New trail loop at Highlands Cashiers Health Foundation (0.14 mi)
- Trail connection improvements from Pilgrim Road to Chesnut Square (0.11 mi)
- Additional wayfinding kiosk at Glenville Cashiers Recreation Center (structure, logo, map)
- Additional wayfinding kiosk at McKinney Meadow (structure, logo, map)
- Add signs along Valley Road (0.58 mi)



# PHASE 3 TOTAL LENGTH: 1.86 MILES

- Connection to High Hampton (0.41 mi)
- Natural surface trail from Post Office along Frank Allen Road (0.14 mi)
- Alley access off of Highway 64 (0.1 mi)
- Cashiers Lake Road addition (0.51 mi)
- Highway 64 and 107 sidewalks, including connection to Ingles (NCDOT Coordination projects) (0.52)
- Natural surface trail connections to Summit Charter and Blue Ridge Schools (0.18 mi)





# RECOMMENDATIONS

## FOCUS ON EQUITY AND UNIVERSAL ACCESS

**STRIVE FOR UNIVERSAL DESIGN AS MUCH AS POSSIBLE.** Universal Design is the design and composition of an environment so that it can be accessed, understood, and used to the greatest extent possible by all people regardless of their age, size, ability, or disability. While full ADA accessibility may not be feasible for all portions of The Ramble, much of it can be updated or built to be accessible to most. Universal design includes wayfinding and its readability for the visually impaired. Lately, most funders require the use of universal design.

WORK FOR AND TELL THE STORY OF HOW THE RAMBLE CAN HELP THE COMMUNITY STRIVE FOR EQUITY. The bigger long-term vision of The Ramble moves beyond a "recreational stroll" into providing equitable access for transportation to places like the health clinic or grocery store. The trail has the opportunity to allow service industry and other lowerwage workers to travel freely in what is now a more autodominated and less friendly environment for pedestrians and bicyclists.



#### CREATE A MANAGEMENT AND MAINTENANCE LONG-TERM STRATEGY

Define what type of users should use all or parts of The Ramble. There is some

debate within Vision Cashiers as to whether bicyclists should be allowed to use the trail. The group, with input from business and landowners which the greenway passes, should come to a consensus on this matter and design accordingly, keeping in mind a ban on cyclists includes families who often have children on bikes. If speed is the issue, trail design paired with reminders to keep a slow speed may help. Another option is to allow for some segments to be bicycle-friendly. Other users to consider (especially as trends change) are: one-wheel users, scooters, e-bikes, etc. Some mention of golf cart access came up in the planning process, especially the connection to High Hampton. These decisions should be made before those segments go into further design.

Develop a maintenance plan. Document annual and semi-annual maintenance needs for resurfacing, repairs of wayfinding, and other features. Painted surface treatments may need touch-ups every year or every other year. Volunteers can annually catalogue maintenance needs. Anticipate repairs, staining of wayfinding posts, and other needs every 3-5 years. Most signage printed on fiberglass panels or other material types have a lifespan of 10 years. Also, consider maintenance of trail surfaces with regard to stormwater and drainage.



Collect location data for all new features implemented. New features (pathways, wayfinding, etc.) should be mapped with georeference when installed. Several free

platforms exist that allow anyone with a smartphone to do this. The Avenza app is recommended. Keeping comprehensive mapping of infrastructure will aid in future planning and management.

Build a Ramble volunteer corps and hold annual maintenance days. Maintenance could include items mentioned above as well as controlling invasive plant species along the corridor, and other needs. Purchase a supply of personal protection equipment like orange vests, gloves, and other materials that will keep volunteers safe.

Develop a funding strategy. Funding of The Ramble will take a balance of private-public funding. Foundation grants, businesses, and community donations can sponsor much of the trail. The pathway itself may be a challenge to fund. North Carolina's Recreation Trails Program (RTP) may be one avenue to pursue. NCDOT funding of safe crossings and sidewalks will be helpful and their recent changes in cost-sharing will be an advantage. NCDOT transportation funding will be difficult to come by because they typically only fund 10 feet + paved asphalt trails. Other regional and national non-profits like AARP and People for Bikes occasionally have grants that could fund The Ramble. The NC Parks and Recreation Trust Fund Grant may be one of the best candidates for funding the restoration of the boardwalk, especially if the boardwalk is paired with environmental interpretation, wayfinding, and the natural surface trail connection to the future Boys and Girls Club facility.

# SECURE THE RAMBLE FOR PERPETUITY

Secure easements for the existing Ramble Greenway. Many sources of funding for trails will require a permanent easement. Vision Cashiers is considering the option of flexible vs. fixed easements.

# **RECOMMENDATIONS** (CONTINUED)

#### SECURE THE RAMBLE FOR PERPETUITY

#### (continued)

Reach out to landowners early. Flexible easements should be placed along property lines outside of building setbacks where possible to reduce need for future relocation. The biggest consideration of an easement is assuring that a trail has been properly designed before the easement is secured. This can include design/ flagging in the field or through construction documents. If flexible easements are desired, language should be written that ensures that if the trail is moved, the same design standards and trail typology can be met. This judgment would be best made by a design professional. Consider who is holding the easement and who will manage it from a record keeping and enforcement of encroachments standpoint. A simplified easement template can be used for all sections and shared with landowners, then the language can be customized where needed.

Consider permanent fixed recreation easements for new sections. Easements for new sections should be negotiated prior to construction. A flexible easement is not recommended, especially for areas considered ADA accessible, as design conditions must be met that may not work if the trail is moved. Additionally, many public funding sources require a 25+ year easement. Cashiers-Highlands Land Trust, as a holder of recreation easements, would be a good fit, but public and nonprofit entities can also hold easements.



#### **CONTINUE TO EXPAND** PARTNERSHIPS

Continue to develop public-private partnerships that can help fund, secure

rights-of-way, and build community support for the Ramble. Some of the more important partnerships include:

NCDOT involvement and cost share. Typically, NCDOT will only fund bicycle-pedestrian projects if they are part of an existing transportation project on the Statewide Transportation Improvements Plan. Currently, only a roundabout at the intersection of Hwy 64 & 107 is planned. Vision Cashiers should continue to engage and monitor plans to ensure this plan's improvements are integrated into NCDOT projects. Advocate for the county's pedestrian plan to integrate The Ramble's proposed improvements to ensure public projects accommodate them.

Local Businesses. Sponsorship of the Ramble wayfinding and placemaking features should be pursued. Local businesses should be sought to sponsor benches or sections of the Ramble. Acknowledgments can be made within these wayfinding features or at kiosks. Also work with local businesses prior to surface treatments in commercial areas to ensure support and good will.

Jackson County. Oversight of the county-wide Pedestrian Plan positions Jackson County as an engaged partner for an improved pedestrian network in Cashiers. Additionally, the Glenville-Cashiers Recreation Park can help implement portions of the Ramble and associated wayfinding/ placemaking amenities. Initial meetings with Jackson County Recreation has suggested they may be open to eventual maintenance, especially on longer connections. Further coordination is needed to determine what kind of easement the county will require in order to help manage The Ramble trail system. The county would encourage 10foot pathways where it can be accommodated. Work to address anything the county will require for ownership and aim to turn over management of portions of The Ramble in the next 3-5 years.

Continue to partner with local schools to outsource some needed work for the Ramble. This could include working with their shop programs, 3-D laser printers, and other programs that could help with implementation.

Local community organizations have a Non-profits. vested interest in the accessibility of the trail system. Seek feedback and ways to partner with organizations like the Boys & Girls Club, the Fontana Regional Library, the Council on Aging, the Cashier Health Foundation, and others.

### ACTIVATE THE RAMBLE TO ELEVATE **VISIBILITY AND OPPORTUNITY**

With Vision Cashiers and members of business, brainstorm and create an activation plan that develops a way to activate the Ramble and make it part of the community's perceived public space. Some potential opportunities for activation could include: A business/art evening stroll, a festival, concerts on the

# **RECOMMENDATIONS** (CONTINUED)

greenway, Ramble 5-K runs, on-line group meet-ups, geocaching, and other ways to bring the Ramble into great public consciousness.

Online/Web App marketing of the Ramble. Several steps can be taken to bring awareness through the virtual world including:

Develop a simple website for the Ramble. This website could be built by students at local schools and at minimum contain a map, images, and business sponsorships. An "interactive" map that allows the viewer to zoom-in/out is a nice feature and should be a free option on ESRI's ArcGIS Online or possibly Google Maps. This could be a student project. The website could be hosted by the Chamber of Commerce, Vision Cashiers, or Jackson County Parks and Recreation.



Coordination to get The Ramble onto existing online mapping platforms like Google Maps and AllTrails or TrailLink (very popular trail app). Many use these as sources to discover local trails. Other platforms like Yelp or Trip Advisor can also host information that allows for user feedback.

Partner with other online programs that bring visitors to The Ramble. Since the greenway travels through and near several ecologically significant areas (like bogs), it could become an attraction. Two programs, Kids in Parks (www. kidsinparks.com) and Eco Explore (www.ecoexplore.net), interpret and promote parks, trails, and natural areas through an app and online, and direct users to sites as part of a "badge" program. Kids in Parks occasionally funds interpretive signage geared towards nature interpretation.

Develop an Avenza map or other kind of geolocated map that can be downloaded online. This map can be hosted on the developed website. Once downloaded into




Phone apps like AllTrails and others actively promote use of trails. Vision Cashiers should consider submitting information to feature The Ramble.

the Avenza free app, users can locate themselves on the system using the phone GPS tracker.

Work with the Jackson County Visitor Bureau and local businesses for marketing of the trail. Provide information about The Ramble so that the county can market it. A brochure or rack card can market The Ramble in concert with local businesses and things to do along The Ramble.

Rollout an implementation strategy for The Ramble Brand. Implementation of wayfinding, distribution of maps, and working with partners to promote The Ramble, can go a long way to building visibility and community support. Additionally some steps that other communities have taken as part of brand rollout include:

- Working with businesses to co-brand or have joint promotion. Work with local businesses like a brewery, barbecue joint, coffee or sandwich shop to name a product (i.e. special brew) after The Ramble, with the option of some proceeds being donated to The Ramble.
- Using The Ramble logo on things like beer glasses, localmade jewelry or coffee mugs, or other creative means.



# **STAKEHOLDER COMMENTS ON THE WAYFINDING GUIDE**

| STAKENOEDER CO   |   | WAITINDIN  |  |  |  |
|--|---|--|--|--|--|
| GENERAL COMMENTS   | KIOSKS  | LIGHTING   | SAFETY   |  |  |
| Need for dog refuse containers and dog<br>refuse bag stations.<br>Several comments about dog trash bags<br>and trash receptacles.  | Name Kiosks for Quadrant Section<br>(i.e. Salamander Kiosk 1)   | Really like lighting<br>fixtures, know some exist<br>already, put everywhere   | Highway 107/64<br>crossings really<br>dangerous. What can<br>we do to improve safety<br>with limitations by NC<br>DOT?   |  |  |
| We need better map! Great to do all the<br>wayfinding along the Ramble, but if we<br>have map that shows what people will pass<br>on the trail, may encourage greater use.<br>Several comments about maps, not<br>for really following trail, but more for<br>knowing what is along the Ramble. Useful<br>marketing tool for Ramble. | <ul> <li>Include Leave No Trace Tips and<br/>Information<br/>(needs to be edited for pathways):</li> <li>Plan Ahead &amp; Prepare</li> <li>Travel and Camp on Durable<br/>Surfaces</li> <li>Dispose of Wast Properly</li> <li>Leave What You Find</li> <li>Minimize Campfire Impacts</li> <li>Respect Wildlife</li> <li>Be Considerate of Other Visitors</li> <li>Several individuals mentioned</li> <li>Leave No Trace information edited<br/>for Ramble.</li> </ul> | Need lighting, but<br>what is cost of running<br>electrical conduit along<br>Ramble? Seems like we<br>could spend our whole<br>budget on lighting.               | Can we put in<br>flashing lights at road<br>crossings?   |  |  |
| "Walkers Only Please" Signage<br>(need to discuss, not sure we are<br>prohibiting bikers)  | Include Glenville-Cashiers Rescue<br>Squad Day Hiking Essentials = PANNIC<br>Free (Preparation, Appropriate<br>Clothing, Navigation, Nutrition,<br>Illumination, Communication, First<br>Aid)   | Since everyone carries<br>cell phones with<br>flashlights could we<br>save money and not<br>have lighting? Like the<br>fixtures, but cost may be<br>prohibitive. | Need flashing lights or<br>a different pavement<br>material or even a bar<br>that comes down when<br>there are people at<br>the places where the<br>Ramble crosses 64 or<br>107. |  |  |
| Have plenty of trash receptacles to avoid trash build up.  | Include First Aid Kits @ Kiosks   |  | What can we do to make the crosswalks safer?   |  |  |
| Water fountains along Ramble.  | Water Bottle Refill Stations @ Kiosks   |  |  |  |  |
| Are there stretches along the Ramble that could be ADA compliant?  | Solar Powered Charging Stations   |  | Will NC DOT let us pay<br>for more elaborate<br>crosswalks?  |  |  |
| Really like painting on surfaces where<br>Ramble crosses road, parking lots, and<br>sidewalks.<br>Several positive comments about<br>stenciling or painting the surface where<br>Ramble trail is not obvious.  | Like stone on kiosk base very much, if<br>too expensive, raise money to build   |  |  |  |  |
| Like use of blazes for wayfinding. Gives<br>Ramble more rustic, out in the woods<br>feel.  | Use of metal/steel in Kiosks and on<br>other wayfinding applications very<br>nice. Looked substantial/permanent.  |  |  |  |  |
| What naming opportunities for fund<br>raising are available? Benches? Kiosks?<br>Businesses? Individuals?  | Like use of mountain laurel branches.   |  |  |  |  |
| Liked reuse of existing posts and kiosks,<br>but suggestions for updated new<br>versions.  |   | This is feedback is fro  |  |  |  |
| Liked colors used and logo supporting<br>the loops.  |   | Vision Cashiers who re<br>Wayfinding Guide. Cor<br>for clarity or gr   | ntent not edited   |  |  |
| 6 Responses were just general "I liked it"<br>comments   |   |  |  |  |  |

# **STAKEHOLDER COMMENTS ON OVERALL IMPLEMENTAION PLAN**

| GENERAL<br>COMMENTS<br>- GUIDING<br>PRINCIPLES,<br>VISION, GOALS  | WAYFINDING<br>GUIDE  | TYPOLOGY<br>SPECIFICATIONS   | PROPOSED<br>TRAIL SYSTEM  | REVITALIZATION<br>& EXTENSION<br>PRIORITIZATION  |
|---|--|--|---|--|
| I thought Equinox was<br>great. The report was very<br>thorough, easy to follow,<br>and organized simply.   | This branding seems<br>effective and on brand with<br>the area.  | 8" is fine w/me, like<br>permeable paving but it<br>has to be PERFECTLY put<br>in…also love the crowned<br>surface. (landscape<br>designer comments) | Like proposed (trail<br>system).  | Can we push the Green sections<br>(pointing to Detail Trail Plan<br>Phasing Plan) into Phase 1?  |
| Guiding Principles on page<br>1 header says 4 guiding<br>principles, but there are<br>only 3 principles listed.   | Include direction arrows on blazes and on bollards.  | How will different<br>surfaces blend along the<br>Ramble?  | Like what Wormy<br>Chestnut has planned.  | Are funds for Phase 1 already<br>available?  |
| I think we have a good<br>opportunity to have<br>certain things sponsored<br>by businesses. Maybe<br>not the entire expense,<br>but some portion with<br>recognition.                           | Wayfinding should be<br>number based or identified<br>for emergencies.   | Crushed (stone) where<br>possible! Comment<br>2nded and 3rded by other<br>participants.  | What will impact of sale of<br>Whiteside property be?   | Can we do loop decals for front<br>doors (like AT)? I would love a<br>salamander on the Library door!  |
| The goals are well defined.   | Leave no Trace, doggie<br>friendly trash bag<br>dispensers.  | What about drainage?   | Are these crosswalks too<br>close (pointing at Highway<br>107 S between Wells Fargo<br>and Frank Allen Road).   | Very Inclusive plan!   |
| Wayfinding and informing community of the Ramble paramount.   | Name/GPS kiosks for<br>location finding.   | ADA compliance so<br>important.  | Can we show directions on<br>Highway detail? i.e. 107S,<br>107N, 64E, 64W.  | How much secured for Phase 1?<br>New parking at Chamber?   |
| New development on 64 -<br>Consider moving Ramble<br>to new sidewalks.  | Crosswalks on 107 are<br>worrisome. It is dangerous.<br>Need crosswalk button to<br>stop traffic.  | Lowest cost material to<br>be able to do more are<br>quickly?  | Like that so much of<br>Cashiers is considered -<br>the plans for extensions<br>are very thoughtful.  | All inclusive plan for pathways<br>very Important (pointing to Phase<br>2 & 3 projects and specifically Blue<br>Ridge and Summit extensions. |
| Would like to incorporate bike path.  | Crosswalks need immediate<br>increased visibility - not<br>safe.   | Like pervious pavement   | Incorporating Frist Aide<br>Stations throughout<br>Ramble   | Cashiers Lake (Road) extension<br>would be least expensive - already<br>exists.  |
| I think we should put<br>bear proof trash cans<br>on the walk. Even if<br>they are not required<br>for Cashiers we are<br>beginning to see more<br>in town so it would be a<br>good investment. | I think we should consider<br>leave no trace and hiking<br>safety tips on wayfinding<br>since this will be used as an<br>entry hike/walk for many. | Like on road greenway well<br>marked   | Ideal route -preference to<br>Zeb Alley rt to Summit.<br>Obstacles on other route.<br>Homeowners, water.  | Agreed with Cashiers Lake (Road)<br>comment above and added -<br>and a beautiful example of our<br>greatest resource - nature!               |
| Safety & Stewardship<br>language, map with key<br>locations, simple first<br>aide kits.   | Glad to see the crossing<br>helps - lights, cones,<br>anything and everything!   | Pervious pavement!   | High consideration for<br>safety at crosswalks for the<br>beginning!  | Development of business<br>sponsorship packages to raise<br>funds for areas that promote foot<br>traffic to those businesses.                |
| Make presentation to property owners.   | Love this branding (arrow<br>pointing to bollards, and<br>painting on bollards, and<br>logo.   | Love bike paths  | Per regional cashiers<br>implementation plan: the<br>greenway down Cashiers<br>Lake Road is awesome.<br>Wish it extended to the<br>Village Green Commons as<br>greenway alsoit is not<br>great to stop and start the<br>width and functionality as<br>you enter the Village Green<br>proper | Would love to include Village<br>Green boardwalkit is a vital like<br>to the heart of the community use<br>areas.                            |

# (COMMENTS CONTINUED)

| GENERAL<br>COMMENTS<br>- GUIDING<br>PRINCIPLES,<br>VISION, GOALS   | WAYFINDING<br>GUIDE   | TYPOLOGY<br>SPECIFICATIONS  | PROPOSED<br>TRAIL SYSTEM   | REVITALIZATION<br>& EXTENSION<br>PRIORITIZATION   |
|--|---|---|--|---|
| Need to consider loop<br>for youth friendly<br>outdoor activities like<br>skateboarding.   | Love all this (pointing to<br>surface treatments) logo<br>incorporating key!!   | Love on road surface<br>treatments  | I think eliminating that<br>small portion (Chestnut<br>Square).  | I really think the Boardwalk<br>should be done to connect that<br>section.  |
| Would surface and<br>distance lend itself to<br>5Ks in the future?   | We need first aide and safety<br>info on all or key wayfinding<br>options. Ex: simple first<br>aide kit   | Preference of higher<br>quality for decreased<br>maintenance frequency<br>and sustainability.   | How flexible are the<br>designers to modification<br>as new parcels are<br>added? There is a large<br>development, for instance,<br>recently proposed to the<br>public to be at corner of<br>107 & 64 (McCauley project<br>behind Subway).   | I love loop names!  |
| Outdoor fitness pull-up<br>etc. off path, community<br>garden, bike racks at<br>trailheads.  | Commercial landowners<br>need to be invited to<br>participate (pointing to<br>Placemaking signs and<br>potential locations).  | Love on road treatment -<br>Hope that we will consider<br>future pavement options<br>for youth activities like<br>skates? Skateboards?  | Trying to link in Blue Ridge<br>School is unrealistic. It<br>is over a mile from the<br>closest connection. The<br>funds to build this are<br>not available and getting<br>pathway easements<br>unattainable. This should<br>not be in the plan. I think<br>the only users would be<br>students. | Is the crosswalk going at the<br>dangerous intersection beside<br>Cornucopia?   |
| Would Highlands<br>Cashiers Health<br>Foundation allow<br>us to put outdoor<br>fitness elements on<br>their property? Very<br>important when COVID<br>has closed gyms. | If we are able to do this<br>signage on crosswalks<br>(pointing to painted wide<br>surface treatments on<br>crosswalks) - we can wait on<br>costly flashing lights. | Pervious pavement is<br>great, versatile, agree need<br>for road treatments, also<br>like natural surface for<br>more full nature sections<br>of Ramble (basically match<br>feel of surrounds).   | Getting a connection to<br>High Hampton should<br>be a high priority. Their<br>occupancy will be high and<br>people will want to shop<br>and walk to town.   | Down the road with the Hampton<br>part, golf cart friendly may make<br>sense and the Hampton can pay<br>for that extra cost but that is<br>several years from now.  |
| I think they are clear and<br>necessary (wayfinding<br>elements).  | Traffic slowing measures<br>leading to crosswalks, speed<br>limits mean nothing on 107<br>& 64.   | Not sure but (Equinox)<br>seemed like they were<br>offering different options<br>for surface material vs a<br>strong recommendation<br>for one? We need to do it<br>right, first time. How much<br>would it cost? Might be<br>able to get the foundation<br>to pay for this on their<br>property. How much? | I do not see the alley we<br>offer pedestrians across<br>from McKinney Meadow.<br>Path at Lake Road/Cashiers<br>School Road.   | The plan calls for sidewalks on<br>Frank Allen Road. I know that is<br>not possible on the (Village Green)<br>side of the road as the water ditch<br>along the frontage is a designated<br>wetland area. (VG) had originally<br>planned for sidewalks with<br>the development of the events<br>parking lot but were not able to<br>for this reason. The same will be<br>true on the other side, which is the<br>reason for the permitting delay<br>with dredging. I believe that Don<br>Jehle was proposing a boardwalk<br>on the south side of FAR. I do not<br>know about the Elevated Builders<br>property. It was developed before<br>the sidewalk ordinance. |

This is feedback is from members of Vision Cashiers who reviewed the draft Wayfinding Guide. Content not edited for clarity or grammar.

# (COMMENTS CONTINUED)

| GENERAL COMMENTS - GUIDING<br>PRINCIPLES, VISION, GOALS  | WAYFINDING<br>GUIDE  | PROPOSED<br>TRAIL SYSTEM   | REVITALIZATION<br>& EXTENSION<br>PRIORITIZATION  |
|--|--|--|--|
| Think the negotiations with new construction prior to development is crucial.  | Love this signage on<br>crosswalks, the bigger the<br>better.  | Could we have a loop all<br>the way around Cashiers<br>Lake? This would be a<br>beautiful hike and a nice<br>loop length.  | Before the pandemic, Jackson<br>County Tourism Development<br>Authority had approved capital<br>improvement funds for the<br>Cashiers Visitor Center to pave<br>both parking lots. While not in<br>the FY2020-2021 budget, (JCTDA)<br>anticipates that this work will<br>take place if not in this FY for sure<br>in the next. That eliminated the<br>expense of gravel resurfacing and<br>parking stops in that location. |
| Maintenance is sooo important. Are the Friends of the<br>Cashiers part of Vision Cashiers umbrella (\$\$, etc.)?   | Who empties doggie<br>stations?  | Show Library as point of<br>interest like Village Green<br>Commons and Library.<br>There is also a kiosk at<br>the entrance to the Village<br>Green at the Post Office,<br>3 existing kiosks (PO,<br>Chestnut Square, Wells<br>Fargo Shopping center). | What seems to make sense is to<br>repair and upgrade what exists<br>now first.   |
| I love it all! Very exciting.  | Incorporate maps and local establishments.   |  | Only start improvements at<br>Whiteside Brewery if can get<br>an easement, otherwise start<br>with Highlands Cashiers Health<br>Foundation property.   |
| It looks very well thought through.  | Existing bollard is sufficient<br>(pointing at new square<br>bollards).  |  |  |
| Typo on page 11, 7 lines from the bottom, right column -<br>take out "ed" in consider.   | Bike & Handicap Accessible symbols when possible.  |  |  |
| Wormy Chestnut property item 13. not a new owner.<br>Current owner is developing the property he has owned<br>for some time.   | Make sure use text<br>"Cashiers Greenway<br>Ramble" with logo to<br>clarify meaning.   |  |  |
| Phase 2 & 3 Projects, Phase 2 in middle of page, second<br>bullet point - Consider changing to " Repair Village<br>Green Bog Walkway/Boardwalk" This will be a more<br>complete description of what we are talking about and<br>highlight this important project!  | I love the wayfinding<br>and branding<br>especially appreciate the<br>loop designations for<br>orientation!                        |  |  |
| What a thorough report and master plan!  | Need good map of<br>Ramble without all retail,<br>restaurants, POI. Then<br>take that map and overlay<br>retail, restaurants, POI. |  |  |
| I don't think (we) really understand the cost associated<br>with various areas due to trail conditions or the<br>potential real cost for the potential extensions. That<br>said they are down the road and the cost will change.<br>The report really gives you very good information and<br>too much on the other would have made it too lengthy<br>to really digest. | Lighting is a great initiative<br>but we need to determine<br>cost. How much?  | This is feedback is f  | rom members of   |
| L  |  | Vision Cashiers who<br>Wayfinding Guide. C   | reviewed the draft<br>ontent not edited  |

for clarity or grammar.

31 CHAPTER 4 | STAKEHOLDER & PUBLIC PROCESS SUMMARY

# (COMMENTS CONTINUED)

for clarity or grammar.

| GENERAL<br>COMMENTS<br>- GUIDING<br>PRINCIPLES,<br>VISION, GOALS  | WAYFINDING<br>GUIDE  | BROAD RECOMMENDATIONS   |  |
|---|--|---|--|
| I say no to bikes. If a<br>parent has their kid on<br>a bike that is fine. But<br>don't advertise it as bike<br>friendly. Your cost go<br>up, the complications<br>go up - it is too much to<br>bite off. | Love the kiosk with the roof<br>and the benches!   | Like the idea of bringing in school kids to give ideas on website or even put it together.  |  |
|   |  | On website , business sponsored opportunities and show events, including volunteer opportunities.   |  |
|   |  | Don't think full ADA is feasible or desirable e.g. behind Subway.   |  |
| People will walk their<br>dogs and they will poop.<br>Need to tell people to<br>pick up and dispose in<br>receptacles.  | Put surface on signage that<br>makes it easier to clean sign<br>(some grafitti found in Sylva)<br>Lighting: one of the<br>wonderful things about this<br>is the incredible night sky.<br>The more lights we add, the<br>less the visiblitiy. If we feel<br>the need of lights, can we go<br>with the dimmest [possible<br>to provide safety? Maybe<br>lower smaller versions like<br>those at the Brewery. | Pedestrians on right of walkway, bicyclists on center of walkway, safety (speed) issue.   |  |
|   |  | Can't push carriages on pebbles   |  |
| I think the work from<br>Equinox was excellent.   |  | Bike friendly materials will be very expensive.   |  |
|   |  | Professional grant writing team for fundraising? Cost/benefit?  |  |
|   |  | There should be a TOTAL COST objective to facilitate solicitations for funding. This should include long-term goal for sidewalks.                               |  |
| Can Equinox use darker<br>type for the plan,  |  | Flexible versus permanent easements?  |  |
| difficult to read on a screen.  | -  | Safe routes to schools, look into.  |  |
| you walk or run certain<br>sections of the Ramble   |  | Always keep students involved. App development?   |  |
| Anything we do needs<br>to comply with Jackson<br>County specs so in the<br>future they can take over   |  | Geocaching to draw people in  |  |
| Sure would be   | _  | I like the idea of student project - increases younger participation. Consistency between the student competition - involvement and their results being chosen. |  |
| wonderfult o have a sidewalk to Ingles  |  | Include maps at Chamber of Commerce.  |  |
|   |  | Maps everywhere with rack.  |  |
|   |  | Getting easementsVision Cashiers is technically the it for now. What if a homeowner/<br>business does not want one?   |  |
|   |  | Do you think we are ok to show the proposed loop around the Future Boys and Girls<br>Club?  |  |
|   |  | Could pathway be open certain hours for biking and certain hours for hiking to avoid conflict between uses?   |  |
|   |  | No motorized vehicles!  |  |
| Vision Cas<br>Wayfindir   | edback is from members of shiers who reviewed the draft or gouide. Content not edited  |   |  |

